

Cambridge International Examinations

Cambridge International Advanced Subsidiary and Advanced Level

GEOGRAPHY 9696/23

Paper 2 Advanced Physical Options

May/June 2015

INSERT

1 hour 30 minutes

READ THESE INSTRUCTIONS FIRST

This Insert contains all the Figures and Photographs referred to in the questions.


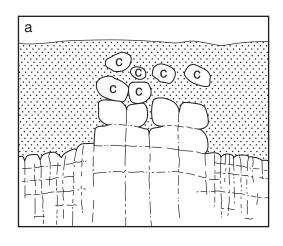
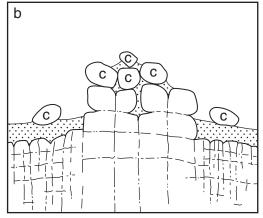


Fig. 1 for Question 2

The formation of tors in a tropical environment





Key

corestone

regolith (weathered rock)

Photograph A for Question 3 A coral atoll in the Caribbean Sea



Photograph B for Question 6

A major mass movement and its impact


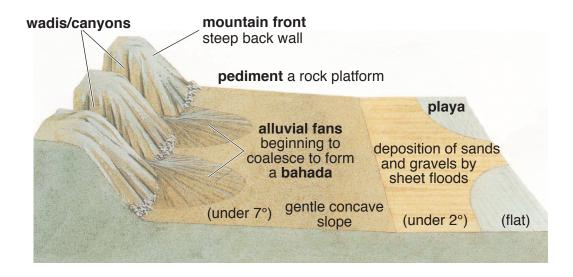


Fig. 2 for Question 7

Block diagram of hot desert landforms



BLANK PAGE

Permission to reproduce items where third-party owned material protected by copyright is included has been sought and cleared where possible. Every reasonable effort has been made by the publisher (UCLES) to trace copyright holders, but if any items requiring clearance have unwittingly been included, the publisher will be pleased to make amends at the earliest possible opportunity.

To avoid the issue of disclosure of answer-related information to candidates, all copyright acknowledgements are reproduced online in the Cambridge International Examinations Copyright Acknowledgements Booklet. This is produced for each series of examinations and is freely available to download at www.cie.org.uk after the live examination series.

Cambridge International Examinations is part of the Cambridge Assessment Group. Cambridge Assessment is the brand name of University of Cambridge Local Examinations Syndicate (UCLES), which is itself a department of the University of Cambridge.